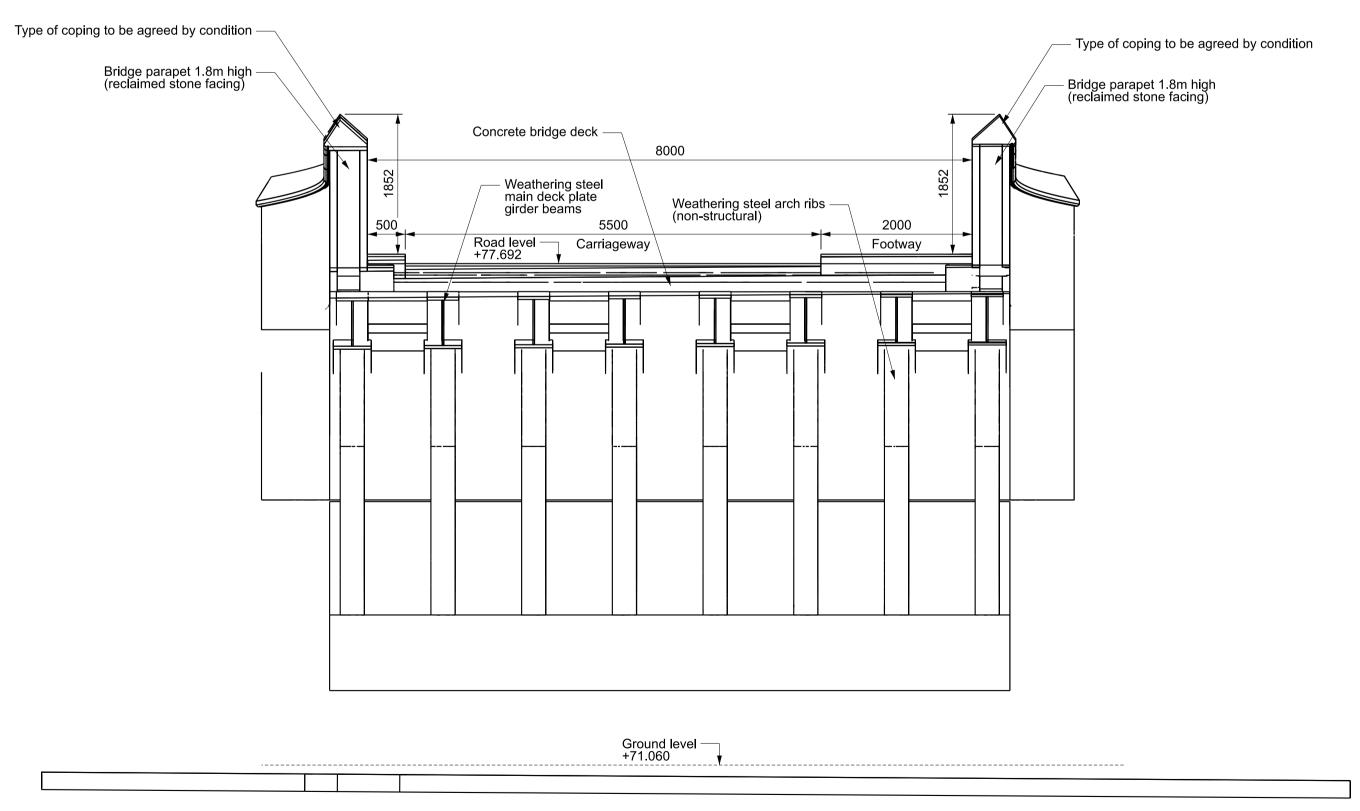
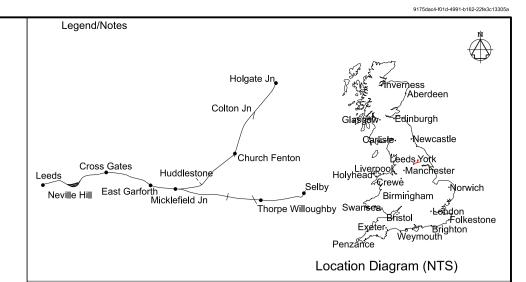


Section C-C: Looking North
Scale 1:50



Section D-D: Looking South
Scale 1:50



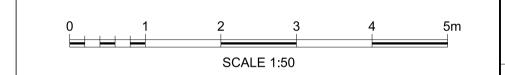
Leeds to Micklefield Enhancements Order

notes

1. All dimensions are in millimetres unless stated otherwise.

2. Do not scale from this drawing.

- In constructing or maintaining the works identified as Scheduled Works in Schedule 1 of the Network Rail (Leeds to Micklefield Enhancements) Order Network Rail may deviate from the dimensions shown on this drawing to the extent permitted by the Order.
- 4. This drawing is to be read in conjunction with:
 151666-TRA-00-HUL4-DRG-R-SG-310001 Location Plan
 151666-TRA-00-HUL4-DRG-R-SG-310002 Proposed Plan
 151666-TRA-00-HUL4-DRG-R-SG-310003 Elevations West
 151666-TRA-00-HUL4-DRG-R-SG-310004 Elevations East
 151666-TRA-00-HUL4-DRG-R-SG-310006 Existing Sections



P01	04/07/23	First Issue	sw	MW	MW
Rev	Date	Description of Revisions	Drawn	Chkd	Appr
_	Fit for Information				itability



Authorised	Signed Electronically Signed	Date
Contractor(s)		

TRU Alliance

	AREA BDY MICKLEFIELD	TO LEEDS CITY STATION	
Type	CAD Drawing	Sub-type Section	
Role	Rail Engineering	Sub-Role Signalling	
Zone			
Phasing	Proposed	Project Stage GRIP 4	

Transpennine Route Upgrade

Contract No. 151666

TRU - East of Leeds

Drawing Title

Listed Building Consent Replacement Austhorpe Lane Bridge

Proposed Sections

1:50 Alternative Re		15.1408	to	Sheet
Scale(s)		ELR & Mileage	4	0
Approved	M.Westwood	Signed	ly Signed	Date 04/07/23
Checked	M.Westwood	Signed Electronical		
Drawn	S.Wilson	Signed Electronical		
Designed	O.McIntosh	Signed		00/01/20

Revision

P01

Sheet Size A1 594 x 841

Drawing Number
151666-TRA-00-HUL4-DRG-R-SG-310005